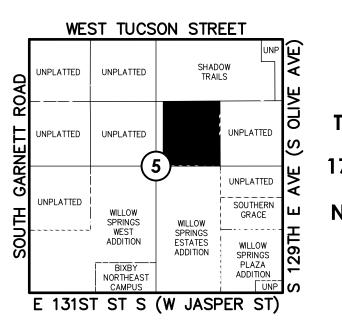
R 14 E



POC

NW CORNER



SUBDIVISION CONTAINS:

ONE HUNDRED FIFTEEN (115) LOTS IN SIX (6) BLOCKS WITH THREE (3) RESERVE AREAS

GROSS SUBDIVISION AREA: 35.162 ACRES

Notes:

- 1. THIS PLAT MEETS THE OKLAHOMA MINIMUM STANDARDS FOR THE PRACTICE OF LAND SURVEYING AS ADOPTED BY THE OKLAHOMA STATE BOARD OF LICENSURE FOR PROFESSIONAL ENGINEERS AND LAND SURVEYORS.
- 2. ALL PROPERTY CORNERS ARE SET 3/8" IRON REBAR WITH YELLOW CAP STAMPED "TANNER RLS 1435" UNLESS OTHERWISE NOTED.
- 3. THE BEARINGS SHOWN HEREON ARE BASED UPON THE OKLAHOMA STATE PLANE COORDINATE SYSTEM, NORTH ZONE (3501), NORTH AMERICAN DATUM 1983 (NAD83); SAID BEARINGS ARE BASED LOCALLY UPON FIELD-OBSERVED TIES TO THE FOLLOWING MONUMENTS:

(a) 5/8" IRON PIN FOUND AT THE NORTHWEST CORNER OF LOT 2 OF SECTION 5;

(b) 1/2" IRON PIN FOUND AT THE SOUTHWEST CORNER OF THE NORTHEAST QUARTER (NE/4) OF SECTION 5;

THE BEARING BETWEEN SAID MONUMENTS BEING SOUTH 1°43'50" EAST.

- ADDRESSES SHOWN ON THIS PLAT ARE ACCURATE AT THE TIME THE PLAT WAS FILED. ADDRESSES ARE SUBJECT TO CHANGE AND SHOULD NEVER BE RELIED ON IN PLACE OF THE LEGAL DESCRIPTION.
- 5. ACCESS AT THE TIME OF PLAT WAS PROVIDED BY SOUTH TAMARACK PLACE AND SOUTH 122ND EAST AVENUE, BOTH BEING PUBLIC STREETS.
- 6. ACCESS IS RESTRICTED AND ADDITIONAL SETBACK AND OTHER CITY OF BROKEN ARROW ZONING ORDINANCE RESTRICTIONS APPLY TO LOTS WITH LOT LINES DESIGNATED "RESTRICTED ACCESS" OR "R.A." THIS NOTE IS IN REFERENCE AND SUBORDINATE TO A SIMILAR PROVISION IN THE RESTRICTIVE COVENANTS.

Curve Table

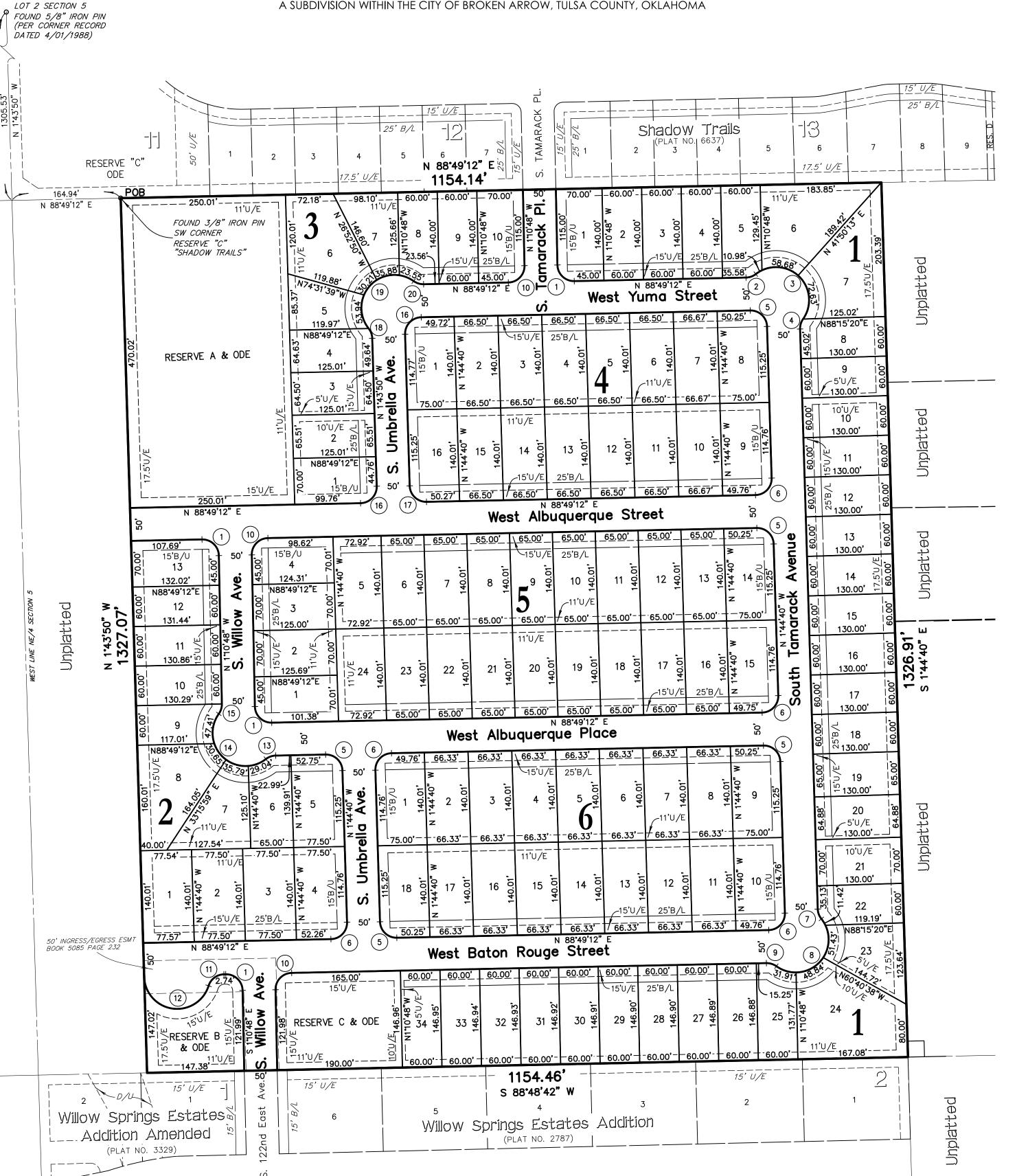
CURVE	LENGTH(L)	RADIUS(R)	$DELTA(\Delta)$	CHORDBRG (CB)	CHORDDIS (CD)	
1	39.27'	25.00'	90°00'00"	N46°10'48"W	35.36'	
2	16.06'	25.00'	36°48'26"	N70°24'59"E	15.79'	
3	142.29'	50.00'	163°03'01"	N46°27'44"W	98.91'	
4	16.06'	25.00'	36°48'26"	N16°39'33"E	15.79'	
5	39.02'	25.00'	89°26'08"	N46°27'44"W	35.18'	
6	39.52'	25.00'	90°33'52"	N43°32'16"E	35.53'	
7	16.14'	25.00'	36°59'40"	N20°14'30"W	15.86'	
8	143.60'	50.00'	164°33'12"	N43°32'16"E	99.09'	
9	16.14'	25.00'	36°59'40"	N72°40'58"W	15.86'	
10	39.27'	25.00'	90°00'00"	N43°49'12"E	35.36'	
11	31.14'	25.00'	71°21'40"	N53°08'22"E	29.16'	
12	141.84'	50.00'	162°32'28"	N81°16'14"W	98.84'	
13	16.09'	25.00'	36°52'12"	N70°23'06"E	15.81'	
14	142.89'	50.00'	163°44'23"	N46°10'48"W	98.99'	
15	16.09'	25.00'	36°52'12"	N17°15'18"E	15.81'	
16	39.51'	25.00'	90°33'02"	N43°32'41"E	35.52'	
17	39.03'	25.00'	89°26'58"	N46°27'19"W	35.19'	
18	16.14'	25.00'	36°59'29"	N20°13'34"W	15.86'	
19	143.58'	50.00'	164°32'00"	N43°32'41"E	99.09'	


20 16.14' 25.00' 36°59'29" N72°41'03"W 15.86'

Preliminary Plat

Shadow Trails II

PART OF THE SOUTHWEST QUARTER (SW/4) OF THE NORTHEAST QUARTER (NE/4) OF SECTION 5 TOWNSHIP 17 NORTH, RANGE 14 EAST OF THE INDIAN MERIDIAN A SUBDIVISION WITHIN THE CITY OF BROKEN ARROW, TULSA COUNTY, OKLAHOMA





Tanner Consulting

OWNER/DEVELOPER: 81st & Memorial, L.L.C.

CONTACT: RICK DODSON 6528 East 101st Street South D-1, Suite 409 Tulsa, Oklahoma 74133 Phone: (918)638-3003

Benchmark 1 💠

ADS - 5/8" REBAR WITH 1 1/2" ALUMINUM CAP-FLUSH-STAMPED "BA 14", SET S.E. OF 121ST ST, AND GARNETT.

(366845.220N, 2604195.317E)

ELEVATION = 618.726' (NAVD 88)

Benchmark 2 💠

CHISELED BOX SET ON TOP OF CURB. LOCATED AT THE SOUTH END OF THE SOUTHEAST CURB RETURN OF THE INTERSECTION OF TAMARACK PLACE AND WEST WINSTON STREET.

(365691.460N, 2607708.010E)

ELEVATION = 646.50' (NAVD 88)

SURVEYOR/ENGINEER: Tanner Consulting, L.L.C.

DAN E. TANNER, P.L.S. NO. 1435 OK CA NO. 2661, EXPIRES 6/30/2019 EMAIL: DAN@TANNERBAITSHOP.COM 5323 South Lewis Avenue Tulsa, Oklahoma 74105 Phone: (918) 745-9929

LEGEND

BUILDING LINE BUILDING LINE & UTILITY EASEMENT **BOOK & PAGE** CHORD BEARING CHORD DISTANCE CENTERLINE **DELTA ANGLE** DOC DOCUMENT DRAINAGE & UTILITY EASEMENT D/U EASEMENT ESMT GOV'T GOVERNMENT LIMITS OF NO ACCESS OVERLAND DRAINAGE EASEMENT RESERVE

R/W RIGHT-OF-WAY U/E UTILITY EASEMENT 1234 ADDRESS ASSIGNED FOUND MONUMENT SET MONUMENT

Council of the City of Broken Arrow,

Attest: City Clerk

Shadow Trails II CASE NO. PT00-000 SHEET 1 OF 3

Preliminary Plat Shadow Trails II

PART OF THE SOUTHWEST QUARTER (SW/4) OF THE NORTHEAST QUARTER (NE/4) OF SECTION 5
TOWNSHIP 17 NORTH, RANGE 14 EAST OF THE INDIAN MERIDIAN
A SUBDIVISION WITHIN THE CITY OF BROKEN ARROW, TULSA COUNTY, OKLAHOMA

Deed of Dedication

KNOW ALL MEN BY THESE PRESENTS:

THAT 81ST & MEMORIAL, L.L.C., AN OKLAHOMA LIMITED LIABILITY COMPANY, HEREINAFTER REFERRED TO AS THE "OWNER/DEVELOPER", IS THE OWNER/DEVELOPER OF THE FOLLOWING DESCRIBED REAL ESTATE SITUATED IN THE CITY OF BROKEN ARROW, TULSA COUNTY, STATE OF OKLAHOMA:

A TRACT OF LAND THAT IS A PART OF THE SOUTHWEST QUARTER OF THE NORTHEAST QUARTER (SW/4 NE/4) OF SECTION FIVE (5), TOWNSHIP SEVENTEEN (17) NORTH, RANGE FOURTEEN (14) EAST OF THE INDIAN MERIDIAN, TULSA COUNTY, STATE OF OKLAHOMA, ACCORDING TO THE U.S. GOVERNMENT SURVEY THEREOF, SAID TRACT BEING MORE PARTICULARLY DESCRIBED AS FOLLOWS:

COMMENCING AT THE NORTHWEST CORNER OF GOVERNMENT LOT 2 OF SAID SECTION 5; THENCE SOUTH 1°43'50" EAST AND ALONG THE WEST LINE OF SAID LOT 2 FOR A DISTANCE OF 1305.53 FEET TO A POINT AT THE SOUTHWEST CORNER OF SAID LOT 2, SAID POINT ALSO BEING THE SOUTHWEST CORNER OF "SHADOW TRAILS", A SUBDIVISION IN THE CITY OF BROKEN ARROW, ACCORDING TO THE RECORDED PLAT THEREOF (PLAT NO. 6637); THENCE NORTH 88°49'12" EAST AND ALONG THE SOUTH LINE OF SAID "SHADOW TRAILS" AND ALONG THE NORTH LINE OF THE SOUTHWEST QUARTER OF THE NORTHWEST QUARTER (SW/4 NE/4) OF SAID SECTION 5 FOR A DISTANCE OF 164.94 FEET TO THE POINT OF BEGINNING;

THENCE NORTH 88°49'12" EAST AND ALONG THE SOUTH LINE OF SAID "SHADOW TRAILS" FOR A DISTANCE OF 1154.14 FEET; THENCE SOUTH 1°44'40" EAST AND ALONG THE EAST LINE OF SAID SW/4 NE/4 FOR A DISTANCE OF 1326.91 FEET TO A POINT AT THE SOUTHEAST CORNER OF SAID SW/4 NE/4, SAID POINT ALSO BEING THE NORTHEAST CORNER OF "WILLOW SPRINGS ESTATES ADDITION", ACCORDING TO THE RECORDED PLAT THEREOF (PLAT NO. 2787); THENCE SOUTH 88°48'42" WEST AND ALONG THE SOUTH LINE OF SAID SW/4 NE/4 AND ALONG THE NORTH LINE OF SAID "WILLOW SPRINGS ESTATES ADDITION" FOR A DISTANCE OF 1154.46 FEET; THENCE NORTH 1°43'50" WEST AND PARALLEL WITH THE WEST LINE OF SAID SW/4 NE/4 FOR A DISTANCE OF 1327.07 FEET TO THE POINT OF BEGINNING;

SAID TRACT CONTAINS 1,531,673 SQUARE FEET OR 35.162 ACRES.

THE BEARINGS SHOWN HEREON ARE BASED UPON THE OKLAHOMA STATE PLANE COORDINATE SYSTEM, NORTH ZONE (3501), NORTH AMERICAN DATUM 1983 (NAD83); SAID BEARINGS ARE BASED LOCALLY UPON FIELD-OBSERVED TIES TO THE FOLLOWING MONUMENTS:

- 1) 5/8" IRON PIN FOUND AT THE NORTHWEST CORNER OF LOT 2 OF SECTION 5;
- 2) 1/2" IRON PIN FOUND AT THE SOUTHWEST CORNER OF THE NORTHEAST QUARTER (NE/4) OF SECTION 5;

THE BEARING BETWEEN SAID MONUMENTS BEING SOUTH 1°43'50" EAST.

THE OWNER/DEVELOPER HAS CAUSED THE SUBDIVISION PARCEL TO BE SURVEYED, STAKED, PLATTED, AND SUBDIVIDED INTO LOTS, BLOCKS, RESERVE AREAS, AND STREETS IN CONFORMITY WITH THE ACCOMPANYING PLAT AND SURVEY THEREOF, AND HAS DESIGNATED THE SUBDIVISION AS "SHADOW TRAILS II", A SUBDIVISION WITHIN THE CITY OF BROKEN ARROW, TULSA COUNTY, OKLAHOMA.

NOW, THEREFORE, THE OWNER/DEVELOPER, FOR THE PURPOSE OF PROVIDING FOR THE ORDERLY DEVELOPMENT OF THE SUBDIVISION AND FOR THE PURPOSE OF INSURING ADEQUATE RESTRICTIONS FOR THE MUTUAL BENEFIT OF THE OWNER/DEVELOPER, ITS SUCCESSORS, GRANTEES AND ASSIGNS, AND THE BENEFICIARIES OF THE COVENANTS SET FORTH BELOW, DOES HEREBY IMPOSE THE FOLLOWING RESTRICTIONS AND COVENANTS, WHICH SHALL BE COVENANTS RUNNING WITH THE LAND AND WHICH SHALL BE ENFORCEABLE BY THE OWNER/DEVELOPER, OWNERS OF ANY PROPERTY WITHIN THE SUBDIVISION, AND THE BENEFICIARIES OF THE COVENANTS SET FORTH BELOW.

SECTION I. STREETS AND UTILITY EASEMENTS

A. PUBLIC STREETS AND UTILITY EASEMENTS

THE OWNER/DEVELOPER DOES HEREBY DEDICATE FOR PUBLIC USE THE STREET RIGHTS-OF-WAY DEPICTED ON THE ACCOMPANYING PLAT AND DOES FURTHER DEDICATE FOR PUBLIC USE THE UTILITY EASEMENTS AS DEPICTED ON THE ACCOMPANYING PLAT AS "U/E" OR "UTILITY EASEMENT" FOR THE SEVERAL PURPOSES OF CONSTRUCTING, MAINTAINING, OPERATING, REPAIRING, REPLACING, AND/OR REMOVING ANY AND ALL PUBLIC UTILITIES, INCLUDING STORM SEWERS, SANITARY SEWERS, TELEPHONE AND COMMUNICATION LINES, ELECTRIC POWER LINES AND TRANSFORMERS, GAS LINES, WATER LINES, AND CABLE TELEVISION LINES, TOGETHER WITH ALL FITTINGS, INCLUDING THE POLES, WIRES, CONDUITS, PIPES, VALVES, METERS, AND EQUIPMENT FOR EACH OF SUCH FACILITIES AND ANY OTHER APPURTENANCES THERETO, WITH THE RIGHTS OF INGRESS AND EGRESS TO AND UPON THE UTILITY EASEMENTS FOR THE USES AND PURPOSES AFORESAID, PROVIDED HOWEVER, THE OWNER/DEVELOPER HEREBY RESERVES THE RIGHT TO CONSTRUCT, MAINTAIN, OPERATE, LAY, AND REPLACE WATER LINES AND SEWER LINES, TOGETHER WITH THE RIGHT OF INGRESS AND EGRESS FOR SUCH CONSTRUCTION, MAINTENANCE, OPERATION, LAYING, AND REPLACING OVER, ACROSS AND ALONG ALL OF THE UTILITY EASEMENTS DEPICTED ON THE PLAT, FOR THE PURPOSE OF FURNISHING WATER AND/OR SEWER SERVICES TO THE AREA INCLUDED IN THE PLAT. THE OWNER/DEVELOPER HEREBY IMPOSES A RESTRICTIVE COVENANT, WHICH COVENANT SHALL BE BINDING ON EACH LOT AND RESERVE AREA OWNER AND SHALL BE ENFORCEABLE BY THE CITY OF BROKEN ARROW, OKLAHOMA, AND BY THE SUPPLIER OF ANY AFFECTED UTILITY SERVICE THAT, WITHIN THE UTILITY EASEMENTS DEPICTED ON THE ACCOMPANYING PLAT, NO BUILDING, STRUCTURE, OR OTHER ABOVE OR BELOW GROUND OBSTRUCTION SHALL BE PLACED, ERECTED, INSTALLED, OR MAINTAINED, PROVIDED HOWEVER, NOTHING HEREIN SHALL BE DEEMED TO PROHIBIT DRIVES, PARKING AREAS, CURBING, OR LANDSCAPING WITHIN SUCH EASEMENTS.

B. UNDERGROUND SERVICE

1. OVERHEAD LINES FOR THE SUPPLY OF ELECTRIC, TELEPHONE, AND COMMUNICATION SERVICES MAY BE LOCATED WITHIN THE PERIMETER UTILITY EASEMENT ALONG THE WEST

BOUNDARY. STREET LIGHT POLES OR STANDARDS MAY BE SERVED BY UNDERGROUND CABLE AND, EXCEPT AS PROVIDED IN THE IMMEDIATELY-PRECEDING SENTENCE, ALL SUPPLY LINES INCLUDING ELECTRIC, TELEPHONE, COMMUNICATION, AND GAS LINES SHALL BE LOCATED UNDERGROUND IN EASEMENTS DEDICATED FOR GENERAL UTILITY SERVICES AND IN THE RIGHTS-OF-WAY OF THE PUBLIC STREETS AS DEPICTED ON THE ACCOMPANYING PLAT. SERVICE PEDESTALS AND TRANSFORMERS, AS SOURCES OF SUPPLY AT SECONDARY VOLTAGES, MAY ALSO BE LOCATED IN THE UTILITY EASEMENTS.

2. UNDERGROUND SERVICE CABLES AND GAS SERVICE LINES TO ALL STRUCTURES WHICH MAY BE LOCATED WITHIN THE SUBDIVISION MAY BE RUN FROM THE NEAREST GAS MAIN, SERVICE PEDESTAL OR TRANSFORMER TO THE POINT OF USAGE DETERMINED BY THE LOCATION AND CONSTRUCTION OF SUCH STRUCTURE AS MAY BE LOCATED UPON EACH LOT OR RESERVE AREA; PROVIDED THAT, UPON INSTALLATION OF A SERVICE CABLE OR GAS SERVICE LINE TO A PARTICULAR STRUCTURE, THE SUPPLIER OF SAID SERVICE SHALL THEREAFTER BE DEEMED TO HAVE A DEFINITIVE, PERMANENT, EFFECTIVE AND NON-EXCLUSIVE RIGHT-OF-WAY EASEMENT ON THE LOT OR RESERVE AREA, COVERING A FIVE FOOT STRIP EXTENDING 2.5 FEET ON EACH SIDE OF THE SERVICE CABLE OR LINE EXTENDING FROM THE GAS MAIN, SERVICE PEDESTAL OR TRANSFORMER TO THE SERVICE ENTRANCE ON SAID STRUCTURE.

3. THE SUPPLIERS OF ELECTRIC, TELEPHONE, COMMUNICATION, AND GAS SERVICES, THROUGH THEIR PROPER AGENTS AND EMPLOYEES, SHALL AT ALL TIMES HAVE THE RIGHT OF ACCESS TO ALL UTILITY EASEMENTS SHOWN ON THE PLAT OR OTHERWISE PROVIDED FOR IN THIS DEED OF DEDICATION FOR THE PURPOSE OF INSTALLING, MAINTAINING, REMOVING, OR REPLACING ANY PORTION OF THE ELECTRIC, TELEPHONE, COMMUNICATION, OR GAS FACILITIES INSTALLED BY THE SUPPLIER OF THE UTILITY SERVICE.

4. THE OWNER OF THE LOT OR RESERVE AREA SHALL BE RESPONSIBLE FOR THE PROTECTION OF THE UTILITY SERVICE FACILITIES LOCATED ON SUCH OWNER'S LOT OR RESERVE AREA AND SHALL PREVENT THE ALTERATION OF GRADE OR ANY CONSTRUCTION ACTIVITY WHICH WOULD INTERFERE WITH THE ELECTRIC, TELEPHONE, COMMUNICATION, OR GAS FACILITIES. EACH SUPPLIER OF SERVICE SHALL BE RESPONSIBLE FOR ORDINARY MAINTENANCE OF THE UTILITY FACILITIES, BUT THE LOT OR RESERVE AREA OWNER SHALL PAY FOR DAMAGES OR RELOCATION OF SUCH FACILITIES CAUSED OR NECESSITATED BY ACTS OF SUCH OWNER OR SUCH OWNER'S AGENTS OR CONTRACTORS. SAID ALTERATIONS OF GRADE AND LIMITATION OF CONSTRUCTION ACTIVITIES SHALL BE LIMITED TO UTILITY EASEMENTS AND DOES NOT APPLY TO AREAS OUTSIDE OF THE UTILITY EASEMENTS DESIGNATED ON THE PLAT.

5. THE FOREGOING COVENANTS SET FORTH IN THIS SUBSECTION B CONCERNING ELECTRIC, TELEPHONE, COMMUNICATION, AND GAS SERVICES SHALL BE ENFORCEABLE BY EACH SUPPLIER OF THE ELECTRIC, TELEPHONE, COMMUNICATION OR GAS SERVICE AND THE OWNER OF THE LOT OR RESERVE AREA AGREES TO BE BOUND HEREBY.

C. WATER AND SEWER SERVICES

1. EACH LOT OR RESERVE AREA OWNER SHALL BE RESPONSIBLE FOR THE PROTECTION OF THE PUBLIC WATER MAINS, PUBLIC SANITARY SEWER MAINS, AND STORM SEWERS LOCATED ON SUCH OWNER'S LOT OR RESERVE AREA.

2. WITHIN THE UTILITY EASEMENTS DEPICTED ON THE PLAT, THE ALTERATION OF GRADE ELEVATIONS IN EXCESS OF THREE (3) FEET FROM THE CONTOURS EXISTING UPON COMPLETION OF THE INSTALLATION OF A PUBLIC WATER MAIN OR SEWER MAIN, OR ANY CONSTRUCTION ACTIVITY WHICH WOULD INTERFERE WITH THE PUBLIC WATER AND SEWER MAINS, SHALL BE PROHIBITED.

3. THE CITY OF BROKEN ARROW, OKLAHOMA, OR ITS SUCCESSORS, SHALL BE RESPONSIBLE FOR THE ORDINARY MAINTENANCE OF THE PUBLIC WATER AND SEWER MAINS, BUT THE OWNER OF EACH LOT OR RESERVE AREA SHALL PAY FOR DAMAGE OR RELOCATION OF SUCH FACILITIES CAUSED OR NECESSITATED BY THE ACTS OF SUCH OWNER OR SUCH OWNER'S AGENTS OR CONTRACTORS.

4. THE CITY OF BROKEN ARROW, OKLAHOMA, OR ITS SUCCESSORS, SHALL AT ALL TIMES HAVE RIGHT OF ACCESS TO ALL UTILITY EASEMENTS DEPICTED ON THE PLAT, OR OTHERWISE PROVIDED FOR IN THIS DEED OF DEDICATION, FOR THE PURPOSE OF INSTALLING, MAINTAINING, REMOVING, OR REPLACING ANY PORTION OF UNDERGROUND WATER, SANITARY SEWER, OR STORM SEWER FACILITIES.

5. THE FOREGOING COVENANTS SET FORTH IN THIS SUBSECTION C SHALL BE ENFORCEABLE BY THE CITY OF BROKEN ARROW, OKLAHOMA, OR ITS SUCCESSORS, AND THE OWNER/DEVELOPER AND OWNERS OF EACH LOT OR RESERVE AREA AGREE TO BE BOUND HEREBY.

D. GAS SERVICE

1. THE SUPPLIER OF GAS SERVICE, THROUGH ITS AGENTS AND EMPLOYEES, SHALL AT ALL TIMES HAVE THE RIGHT OF ACCESS TO ALL UTILITY EASEMENTS SHOWN ON THE PLAT, OR AS PROVIDED FOR IN THIS DEED OF DEDICATION, FOR THE PURPOSE OF INSTALLING, REMOVING, REPAIRING, OR REPLACING ANY PORTION OF THE FACILITIES INSTALLED BY THE SUPPLIER OF GAS SERVICE.

2. THE OWNER OF THE LOT OR RESERVE AREA SHALL BE RESPONSIBLE FOR THE PROTECTION OF THE UNDERGROUND GAS FACILITIES LOCATED WITHIN SUCH OWNER'S LOT OR RESERVE AREA AND SHALL PREVENT THE ALTERATION OF GRADE OR ANY OTHER CONSTRUCTION ACTIVITY WHICH WOULD INTERFERE WITH THE GAS SERVICE. THE SUPPLIER OF THE GAS SERVICE SHALL BE RESPONSIBLE FOR THE ORDINARY MAINTENANCE OF SAID FACILITIES, BUT THE LOT OR RESERVE AREA OWNER SHALL PAY FOR DAMAGE OR RELOCATION OF SUCH FACILITIES CAUSED OR NECESSITATED BY THE ACTS OF SUCH OWNER OR SUCH OWNER'S AGENTS OR CONTRACTORS.

3. THE FOREGOING COVENANTS SET FORTH IN THIS SUBSECTION D SHALL BE ENFORCEABLE BY THE SUPPLIER OF THE GAS SERVICE AND THE OWNER OF THE LOT OR RESERVE AREA AGREES TO BE BOUND HEREBY.

E. SURFACE DRAINAGE

EACH LOT SHALL RECEIVE AND DRAIN, IN AN UNOBSTRUCTED MANNER, THE STORM AND SURFACE WATERS FROM LOTS, EASEMENTS, AND DRAINAGE AREAS OF HIGHER ELEVATION. NO LOT OR RESERVE AREA OWNER SHALL CONSTRUCT OR PERMIT TO BE CONSTRUCTED ANY FENCING OR OTHER OBSTRUCTIONS WHICH WOULD IMPAIR THE DRAINAGE OF STORM OR SURFACE WATERS OVER AND ACROSS SUCH OWNER'S LOT OR RESERVE AREA. THE FOREGOING COVENANTS SET FORTH IN THIS SUBSECTION E SHALL BE ENFORCEABLE BY ANY AFFECTED LOT OR RESERVE AREA OWNER AND BY THE CITY OF BROKEN ARROW, OKLAHOMA.

F. PAVING AND LANDSCAPING WITHIN EASEMENTS

THE OWNER OF THE LOT OR RESERVE AREA AFFECTED SHALL BE RESPONSIBLE FOR REPAIR OF DAMAGE TO LANDSCAPING OR PAVING OCCASIONED BY THE NECESSARY INSTALLATION OR MAINTENANCE OF THE UNDERGROUND WATER, SEWER, STORM SEWER, GAS, COMMUNICATION, OR ELECTRIC FACILITIES WITHIN THE UTILITY EASEMENTS DEPICTED ON THE ACCOMPANYING PLAT, PROVIDED, HOWEVER, THAT THE CITY OF BROKEN ARROW, OR THE SUPPLIER OF THE UTILITY SERVICE, SHALL USE REASONABLE CARE IN THE PERFORMANCE OF SUCH ACTIVITIES.

G. ACCESS RESTRICTIONS

ACCESS IS RESTRICTED AND ADDITIONAL SETBACK AND OTHER CITY OF BROKEN ARROW ZONING ORDINANCE RESTRICTIONS APPLY TO LOTS WITH LOT LINES DESIGNATED "RESTRICTED ACCESS" OR "P.A."

H. SIDEWALKS

1. INTERIOR SIDEWALKS SHALL BE CONSTRUCTED BY EACH PROPERTY OWNER IN COMPLIANCE WITH THE ENGINEERING DESIGN STANDARDS OF THE CITY OF BROKEN ARROW.

2. SIDEWALKS WILL BE CONSTRUCTED BY THE OWNER/DEVELOPER ALONG ALL STREETS ADJACENT TO ALL RESERVE AREAS.

I. OVERLAND DRAINAGE EASEMENTS

1. THE OWNER/DEVELOPER DOES HEREBY DEDICATE TO THE PUBLIC PERPETUAL AND NON-EXCLUSIVE EASEMENTS ON, OVER, AND ACROSS THOSE AREAS DESIGNATED AND SHOWN ON THE ACCOMPANYING PLAT AS "OVERLAND DRAINAGE EASEMENT" FOR THE PURPOSE OF PERMITTING THE OVERLAND FLOW, CONVEYANCE, AND DISCHARGE OF STORMWATER RUNOFF FROM THE VARIOUS AREAS WITHIN THE SUBDIVISION AND FROM ADJACENT PROPERTIES NOT INCLUDED WITHIN THE SUBDIVISION.

2. DRAINAGE FACILITIES LOCATED WITHIN OVERLAND DRAINAGE EASEMENTS SHALL BE CONSTRUCTED IN ACCORDANCE WITH THE ADOPTED STANDARDS OF THE CITY OF BROKEN ARROW, OKLAHOMA, AND PLANS AND SPECIFICATIONS APPROVED BY THE ENGINEERING AND CONSTRUCTION DEPARTMENT OF THE CITY OF BROKEN ARROW, OKLAHOMA.

3. NO FENCE, WALL, BUILDING, OR OTHER OBSTRUCTION SHALL BE PLACED OR MAINTAINED WITHIN AN OVERLAND DRAINAGE EASEMENT NOR SHALL THERE BY ANY ALTERATION OF GRADE IN SAID EASEMENTS UNLESS APPROVED BY THE ENGINEERING AND CONSTRUCTION DEPARTMENT OF THE CITY OF BROKEN ARROW, OKLAHOMA, PROVIDED THAT THE PLANTING OF TURF SHALL NOT REQUIRE THE APPROVAL OF THE ENGINEERING AND CONSTRUCTION DEPARTMENT OF THE CITY OF BROKEN ARROW, OKLAHOMA.

4. DRAINAGE FACILITIES LOCATED WITHIN OVERLAND DRAINAGE EASEMENTS SHALL BE MAINTAINED BY THE OWNER OF THE LOT OR RESERVE AREA CONTAINING SUCH EASEMENTS TO THE EXTENT NECESSARY TO ACHIEVE THE INTENDED DRAINAGE FUNCTIONS, INCLUDING REPAIR OF APPURTENANCES, REMOVAL OF OBSTRUCTIONS AND SILTATION, AND CUSTOMARY GROUNDS MAINTENANCE, IN ACCORDANCE WITH STANDARDS AND SPECIFICATIONS APPROVED BY THE CITY OF BROKEN ARROW, OKLAHOMA. IN THE EVENT THE OWNER OF THE LOT OR RESERVE AREA FAILS TO PROPERLY MAINTAIN THE OVERLAND DRAINAGE EASEMENT LOCATED THEREON OR, IN THE EVENT OF THE PLACEMENT OF AN OBSTRUCTION WITHIN SUCH EASEMENTS. OR THE UNAPPROVED ALTERATION OF GRADE THEREIN, THE CITY OF BROKEN ARROW, OKLAHOMA, OR ITS DESIGNATED CONTRACTOR, MAY ENTER THE OVERLAND DRAINAGE EASEMENT AREA AND PERFORM MAINTENANCE NECESSARY TO ACHIEVE THE INTENDED DRAINAGE FUNCTIONS AND MAY REMOVE ANY OBSTRUCTION OR CORRECT ANY ALTERATION OF GRADE, AND THE COSTS SHALL BE PAID BY SAID LOT OR RESERVE AREA OWNER. IN THE EVENT THE LOT OR RESERVE AREA OWNER FAILS TO PAY THE COST OF MAINTENANCE AFTER RECEIPT OF A STATEMENT OF COSTS FROM THE CITY OF BROKEN ARROW, OKLAHOMA, THE CITY MAY FILE OF RECORD A COPY OF THE STATEMENT OF COSTS IN THE RECORDS OF THE TULSA COUNTY CLERK, AND THEREAFTER THE COSTS SHALL BE A LIEN AGAINST THE LOT OR RESERVE AREA. A LIEN ESTABLISHED AS PROVIDED ABOVE MAY BE FORECLOSED BY THE CITY OF BROKEN ARROW, OKLAHOMA.

5. THE COVENANTS SET FORTH IN THIS SUBSECTION I SHALL BE ENFORCEABLE BY THE CITY OF BROKEN ARROW, OKLAHOMA, OR ITS SUCCESSORS, AND THE OWNERS OF EACH LOT OR RESERVE AREA AGREE TO BE BOUND BY THESE COVENANTS.

SECTION II. RESERVE AREAS

A. RESERVE AREAS A, B, AND C

RESERVE AREAS A, B, AND C ARE DESIGNATED TO BE USED FOR OPEN SPACE, UTILITIES, STORMWATER DRAINAGE AND DETENTION FACILITIES, AND PRIVATE RECREATIONAL FACILITIES AS MAY BE APPROVED BY THE CITY OF BROKEN ARROW, AND ARE RESERVED FOR FUTURE CONVEYANCE TO THE HOMEOWNERS' ASSOCIATION.

B. ALL RESERVES

1. ALL COSTS AND EXPENSES ASSOCIATED WITH ALL RESERVE AREAS, INCLUDING MAINTENANCE OF VARIOUS IMPROVEMENTS AND RECREATIONAL FACILITIES, SHALL BE THE RESPONSIBILITY OF THE OWNERS THEREOF, WHICH SHALL BE THE HOMEOWNERS' ASSOCIATION UPON CONVEYANCE OF SUCH RESERVE AREAS TO THE ASSOCIATION. THE CITY OF BROKEN ARROW SHALL NOT BE LIABLE FOR ANY DAMAGE OR REMOVAL OF ANY LANDSCAPING OR IRRIGATION SYSTEMS IN ANY RESERVE AREA

2. IN THE EVENT ANY RESERVE AREA OWNER FAILS MAINTAIN THE RESERVE AREA, THE CITY OF BROKEN ARROW, OKLAHOMA, OR ITS DESIGNATED CONTRACTOR, MAY ENTER THE RESERVE AREA AND PERFORM THE NECESSARY MAINTENANCE, AND THE COSTS THEREOF SHALL BE PAID BY THE OWNER THEREOF. IN THE EVENT SUCH OWNER FAILS TO PAY THE COST OF SAID MAINTENANCE, AFTER COMPLETION OF THE MAINTENANCE BY AND RECEIPT OF A STATEMENT OF COSTS FROM THE CITY OF BROKEN ARROW, OKLAHOMA, THE CITY MAY FILE OF RECORD A COPY OF THE STATEMENT OF COSTS, AND THEREAFTER THE COSTS SHALL BE A LIEN AGAINST EACH OF THE LOTS WITHIN THE SUBDIVISION, WHICH LIEN MAY BE FORECLOSED BY THE CITY OF BROKEN ARROW, OKLAHOMA, OR THE CITY OF BROKEN ARROW OR THE BROKEN ARROW ENGINEERING AND CONSTRUCTION DEPARTMENT MAY ADD SUCH BILLING PRORATED UPON THE RESIDENTIAL LOT OWNER'S WATER

BILL, WHICH METHOD OF COLLECTION SHALL BE DETERMINED BY THE CITY OF BROKEN ARROW.

3. EACH LOT AND RESERVE AREA OWNER OR RESIDENT AND/OR MEMBER OF THE HOMEOWNERS' ASSOCIATION AGREES TO HOLD HARMLESS THE OWNER/DEVELOPER AND THE CITY OF BROKEN ARROW, AND THEIR RESPECTIVE AGENTS AND REPRESENTATIVES, FROM ALL CLAIMS, DEMANDS, LIABILITIES, OR DAMAGES ARISING IN CONNECTION WITH THE OWNERSHIP OR USE OF THE RESERVE AREAS AND THE FACILITIES AND IMPROVEMENTS CONSTRUCTED OR SITUATED THEREIN AND FURTHER AGREES THAT NEITHER THE CITY OF BROKEN ARROW NOR THE OWNER/DEVELOPER SHALL BE LIABLE TO THE LOT OR RESERVE AREA OWNER OR RESIDENT AND/OR MEMBER OF THE HOMEOWNERS' ASSOCIATION OR ANY GUEST, VISITOR OR INVITEE THEREOF FOR ANY DAMAGE TO PERSON OR PROPERTY CAUSED BY ACTION, OMISSION OR NEGLIGENCE OF ANY LOT OR RESERVE AREA OWNER OR RESIDENT AND/OR MEMBER OF THE ASSOCIATION OR ANY GUEST, VISITOR OR INVITEE THEREOF.

SECTION III. HOMEOWNERS' ASSOCIATION

A. FORMATION

THE OWNER/DEVELOPER HAS FORMED THE SHADOW TRAILS HOMEOWNERS' ASSOCIATION, INC. (HEREIN REFERRED TO AS THE "HOMEOWNERS' ASSOCIATION" OR THE "ASSOCIATION") PRESENTLY COMPRISED OF THE OWNERS OF ALL RESIDENTIAL LOTS WITHIN SHADOW TRAILS (PLAT NO. 6637). THE ASSOCIATION HAS BEEN ESTABLISHED IN ACCORDANCE WITH THE STATUTES OF THE STATE OF OKLAHOMA FOR THE GENERAL PURPOSES OF MAINTAINING THE COMMON AREAS WITHIN SHADOW TRAILS, INCLUDING BUT WITHOUT LIMITATION THE STORM WATER DETENTION FACILITIES AND RESERVE AREAS, AND ENHANCING THE VALUE, DESIRABILITY AND ATTRACTIVENESS OF THE SHADOW TRAILS ADDITION. SHADOW TRAILS II ADJOINS SHADOW TRAILS AND SHALL BE ANNEXED TO OR MERGED WITH THE GEOGRAPHIC JURISDICTION OF THE SHADOW TRAILS HOMEOWNERS' ASSOCIATION, INC. MOREOVER, THE SHADOW TRAILS HOMEOWNERS' ASSOCIATION, INC. SHALL ADDITIONALLY MAINTAIN THE COMMON AREAS WITHIN SHADOW TRAILS II INCLUDING, WITHOUT LIMITATION, ALL RESERVE AREAS AND STORMWATER DRAINAGE AND DETENTION FACILITIES WITHIN SHADOW TRAILS II, AND THE COMMON AREAS OF ANY OTHER SUBDIVISION WHICH MAY SUBSEQUENTLY BE ANNEXED TO THE GEOGRAPHIC JURISDICTION OF THE ASSOCIATION, AND THE ASSOCIATION SHALL OTHERWISE ENHANCE THE VALUE, DESIRABILITY, AND ATTRACTIVENESS OF SHADOW TRAILS II AND OF ANY OTHER SUBDIVISION WHICH MAY BE SUBSEQUENTLY ANNEXED TO THE GEOGRAPHIC JURISDICTION OF THE ASSOCIATION.

B. MEMBERSHIP

EVERY RECORD OWNER OF A FEE INTEREST OF A LOT WITHIN SHADOW TRAILS II SHALL BE A MEMBER OF THE SHADOW TRAILS HOMEOWNERS' ASSOCIATION, INC. AND SUCH MEMBERSHIP SHALL BE APPURTENANT TO AND SHALL NOT SEPARATED FROM THE OWNERSHIP OF THE LOT. THE ACCEPTANCE OF A DEED TO A LOT SHALL CONSTITUTE ACCEPTANCE OF MEMBERSHIP IN THE ASSOCIATION AS OF THE DATE OF RECORDING OF THE DEED.

C. ASSESSMENT

EACH RECORD OWNER OF A LOT SHALL BE SUBJECT TO ASSESSMENT BY THE HOMEOWNERS' ASSOCIATION FOR THE PURPOSES OF IMPROVEMENT AND MAINTENANCE OF THE STORM WATER DETENTION FACILITIES. RESERVE AREAS AND OTHER COMMON AREAS.

SECTION IV. PRIVATE COVENANTS

A. GENERAL

FOR THE PURPOSE OF PROVIDING FOR THE ORDERLY DEVELOPMENT OF THE SUBDIVISION, AND FOR THE PURPOSE OF MAINTAINING CONFORMITY AND COMPATIBILITY OF IMPROVEMENTS THEREIN, THE OWNER DOES HEREBY IMPOSE THE FOLLOWING RESTRICTIONS AND COVENANTS WHICH SHALL BE BE COVENANTS RUNNING WITH THE LAND, AND SHALL BE BINDING UPON THE OWNER/DEVELOPER, ITS SUCCESSORS AND ASSIGNS, AND SHALL BE ENFORCEABLE AS HEREINAFTER

B. DEVELOPMENT AND CONSTRUCTION STANDARDS:

1. ARCHITECTURAL COMMITTEE:

a. FORMATION. AN ARCHITECTURAL COMMITTEE IS HEREBY FORMED AND SHALL APPROVE ALL PLANS FOR ANY STRUCTURE TO BE BUILT ON ANY LOT AND SHALL ALSO BE RESPONSIBLE FOR INTERPRETING THE DEVELOPMENT AND CONSTRUCTION STANDARDS CONTAINED HEREIN. THE ARCHITECTURAL COMMITTEE SHALL CONSIST OF NOT LESS THAN ONE (1) NOR MORE THAN THREE (3) MEMBERS TO BE APPOINTED BY THE OWNER/DEVELOPER UNTIL RESIDENCES HAVE BEEN CONSTRUCTED ON ALL LOTS IN THE SUBDIVISION AND SOLD TO RESIDENTIAL USERS; THEREAFTER, THE MEMBERS OF THE ARCHITECTURAL COMMITTEE SHALL BE APPOINTED BY THE HOMEOWNERS' ASSOCIATION. PROVIDED, HOWEVER, THAT OWNER/DEVELOPER MAY, AT ANY TIME AND IN ITS SOLE DISCRETION, ASSIGN AND TRANSFER THE RESPONSIBILITY FOR THE APPOINTMENT OF THE ARCHITECTURAL COMMITTEE TO THE HOMEOWNERS' ASSOCIATION.

b. COMMITTEE PURPOSE. THE ARCHITECTURAL COMMITTEE'S PURPOSE IS TO PROMOTE GOOD DESIGN AND COMPATIBILITY WITHIN THE SUBDIVISION AND, IN ITS REVIEW OF PLANS OR DETERMINATION OF ANY WAIVER AS HEREINAFTER AUTHORIZED, IT MAY TAKE INTO CONSIDERATION THE NATURE AND CHARACTER OF THE PROPOSED BUILDING OR STRUCTURE, THE MATERIALS OF WHICH IT IS TO BE BUILT, THE AVAILABILITY OF ALTERNATIVE MATERIALS, THE SITE UPON WHICH IT IS PROPOSED TO BE ERECTED, AND THE HARMONY THEREOF WITH THE SURROUNDING AREA. THE ARCHITECTURAL COMMITTEE SHALL NOT BE LIABLE FOR ANY APPROVAL, DISAPPROVAL, OR FAILURE TO APPROVE HEREUNDER, AND ITS APPROVAL OF BUILDING PLANS SHALL NOT CONSTITUTE A WARRANTY OR RESPONSIBILITY FOR BUILDING METHODS, MATERIALS, PROCEDURES, STRUCTURAL DESIGN, GRADING OR DRAINAGE, OR CODE VIOLATIONS. THE APPROVAL OR FAILURE TO APPROVE BUILDING PLANS SHALL NOT BE DEEMED A WAIVER OF ANY RESTRICTION, UNLESS THE ARCHITECTURAL COMMITTEE IS HEREINAFTER AUTHORIZED TO GRANT THE PARTICULAR WAIVER. NOTHING HEREIN CONTAINED SHALL BE DEEMED TO PREVENT ANY LOT OWNER IN THE SUBDIVISION FROM PROSECUTING ANY LEGAL ACTION

SHEET 1 OF 3

Preliminary Plat Shadow Trails II

PART OF THE SOUTHWEST QUARTER (SW/4) OF THE NORTHEAST QUARTER (NE/4) OF SECTION 5
TOWNSHIP 17 NORTH, RANGE 14 EAST OF THE INDIAN MERIDIAN
A SUBDIVISION WITHIN THE CITY OF BROKEN ARROW, TULSA COUNTY, OKLAHOMA

Deed of Dedication (Continued)

RELATING TO IMPROVEMENTS WITHIN THE SUBDIVISION WHICH THEY WOULD OTHERWISE BE ENTITLED TO PROSECUTE.

- c. ARCHITECTURAL PLANS. ARCHITECTURAL PLANS TO BE SUBMITTED IN DUPLICATE AND APPROVED IN ACCORDANCE HEREWITH SHALL INCLUDE, AT A MINIMUM, THE FOLLOWING WITH REGARD TO EACH IMPROVEMENT TO BE CONSTRUCTED OR SITUATED UPON ANY LOT IN THE SUBDIVISION:
 - (1) AN ACCURATE SITE PLAN,
 - (2) AN ACCURATE FLOOR PLAN,(3) ALL EXTERIOR ELEVATIONS AND COLOR SCHEME,
 - (4) DRAINAGE AND GRADING PLANS, AND
 - (5) THE COMPOSITION OF ALL ROOFING AND EXTERNAL BUILDING MATERIALS.
- d. Plan Review. In the event the architectural committee fails to approve or disapprove plans and specifications submitted to it as herein required within twenty (20) days after submission, the plans so submitted shall be deemed approved. The development and use of the subject lot shall thereafter be in substantial compliance with the approved plans or approved amendments thereto. In the event no suit to enjoin the erection of the building or structure or the making of an alteration has been commenced prior to the 30th day following completion thereof, approval of the architectural committee shall not be required and this covenant shall be deemed to have been fully complied with.
- e. TRANSFER OF DUTIES. THE POWERS AND DUTIES OF THE ARCHITECTURAL COMMITTEE SHALL BE TRANSFERRED TO THE HOMEOWNERS' ASSOCIATION UPON WRITTEN ASSIGNMENT TO SAID HOMEOWNERS' ASSOCIATION BY THE ARCHITECTURAL COMMITTEE, AND THEREAFTER THE FOREGOING POWERS AND DUTIES SHALL BE EXERCISED BY THE BOARD OF DIRECTORS OF THE HOMEOWNERS' ASSOCIATION.
- 2. USE. THE USE OF THE LOTS SHALL BE LIMITED TO DETACHED SINGLE FAMILY RESIDENCES AND CUSTOMARY ACCESSORY USES. ONLY ONE RESIDENCE SHALL BE PERMITTED UPON A LOT.
- 3. MINIMUM YARDS. NO BUILDING SHALL BE LOCATED NEARER TO A BOUNDARY OF A LOT THAN THE BUILDING LINES DEPICTED ON THE ACCOMPANYING PLAT. WHERE NO BUILDING LINE IS DEPICTED FOR A SIDE YARD, NO BUILDING SHALL BE LOCATED NEARER THAN 5 FT. TO ANY SIDE LOT LINE. NOTWITHSTANDING THE ABOVE, NO BUILDING SHALL ENCROACH UPON ANY EASEMENT DEPICTED UPON THE ACCOMPANYING PLAT.
- 4. FLOOR AREA. SINGLE STORY DWELLINGS SHALL HAVE A MINIMUM OF 2,000 SQUARE FEET OF FINISHED, HEATED LIVING AREA. DWELLINGS WITH MORE THAN ONE (1) STORY SHALL HAVE A MINIMUM OF 2,600 SQUARE FEET OF FINISHED, HEATED LIVING AREA WITH THE FIRST FLOOR HAVING A MINIMUM OF 1,600 SQUARE FEET OF FINISHED, HEATED LIVING AREA. THE COMPUTATION OF LIVING AREA SHALL EXCLUDE GARAGES, OPEN SPACES, AND BREEZEWAYS.
- 5. MAXIMUM BUILDING HEIGHT. NO BUILDING SHALL EXCEED THIRTY-FIVE FEET IN HEIGHT.
- 6. GARAGES. EACH DWELLING SHALL HAVE AN ATTACHED, ENCLOSED GARAGE PROVIDING SPACE FOR A MINIMUM OF TWO AUTOMOBILES. CARPORTS ARE PROHIBITED. GLASS IN VEHICULAR ENTRY DOORS IS PROHIBITED.
- 7. FOUNDATIONS. THE EXTERIOR SURFACE OF ANY EXPOSED FOUNDATION, INCLUDING STEM WALLS, SHALL BE OF BRICK, STONE, OR STUCCO.
- 8. MASONRY. THE EXTERIOR WALLS (EXCLUDING WINDOWS AND DOORS) SHALL BE 75% BRICK, NATURAL ROCK, OR STUCCO. VINYL SIDING OF ANY EXTERIOR WALL IS PROHIBITED. THE ARCHITECTURAL COMMITTEE MAY IN THE PARTICULAR INSTANCE AND UPON WRITTEN REQUEST APPROVE A WAIVER OF THE RESTRICTIONS SET FORTH IN THIS SUBSECTION.
- 9. WINDOWS. VINYL WINDOWS SHALL BE USED. METAL WINDOWS ARE RESTRICTED; HOWEVER, THE ARCHITECTURAL COMMITTEE MAY IN THE PARTICULAR INSTANCE AND UPON WRITTEN REQUEST APPROVE A WAIVER OF THE METAL WINDOW RESTRICTIONS SET FORTH IN THIS SUBSECTION.
- 10. ROOF FLASHING. EXPOSED ROOF FLASHING, VENT PIPES, AND CHIMNEY COVERS SHALL BE
- 11. ROOF PITCH. NO DWELLING SHALL HAVE A ROOF PITCH OF LESS THAN 5/12, PROVIDED HOWEVER, THE ARCHITECTURAL COMMITTEE MAY, IN THE PARTICULAR INSTANCE AND UPON WRITTEN REQUEST, APPROVE A WAIVER OF THIS RESTRICTION TO PERMIT A DWELLING HAVING A FLAT ROOF AREA EQUAL TO NO MORE THAN TWENTY PERCENT (20%) OF THE AREA COVERED BY ALL ROOF SURFACES.
- 12. ROOFING MATERIALS. ROOFING SHALL BE COMPOSITION SHINGLE ROOF LANDMARK, PROVIDED HOWEVER, IF FEDERAL, STATE, OR LOCAL LAWS PROHIBIT SUCH ROOFING OR SUBSTANTIALLY IMPAIR THE ENFORCEMENT OF THIS RESTRICTION, OR IF LANDMARK ROOFING IS NOT REASONABLY AVAILABLE, THE ARCHITECTURAL COMMITTEE MAY APPROVE FOR THE SUBDIVISION, SPECIFICATIONS FOR ALTERNATIVE ROOFING THAT IS HEAVY DUTY ORGANIC OR INORGANIC COMPOSITION SHINGLE WHICH SIMULATES "WEATHERED WOOD" LOOK.
- 13. ON-SITE CONSTRUCTION. NO EXISTING OR OFF-SITE BUILT DWELLING SHALL BE MOVED ONTO OR PLACED ON ANY LOT.
- 14. OUTBUILDINGS. OUTBUILDINGS ARE PROHIBITED. HOWEVER, THE ARCHITECTURAL COMMITTEE MAY, IN THE PARTICULAR INSTANCE AND UPON WRITTEN REQUEST, APPROVE A WAIVER OF THE RESTRICTIONS SET FORTH IN THIS SUBSECTION.
- 15. SWIMMING POOLS. ABOVE GROUND SWIMMING POOLS ARE PROHIBITED.
- 16. INTERIOR FENCING. INTERIOR FENCING OR WALLS SHALL NOT EXTEND BEYOND THE FRONT BUILDING LINE OF THE LOT, AND IF A DWELLING IS BUILT BEHIND THE FRONT BUILDING LINE OF A LOT, NO FENCE MAY EXTEND BEYOND THAT POINT NEAREST THE STREET AT EACH END CORNER OF THE DWELLING. INTERIOR FENCES OR WALLS SHALL BE OF WOOD, BRICK, STUCCO, NATURAL STONE OR WROUGHT IRON. CHAIN LINK, BARBED WIRE, MESHED OR OTHER METAL FENCING IS

SPECIFICALLY PROHIBITED. NO INTERIOR FENCE OR WALL SHALL EXCEED SIX FEET IN HEIGHT. THE ARCHITECTURAL COMMITTEE MAY, IN THE PARTICULAR INSTANCE AND UPON WRITTEN REQUEST, APPROVE A WAIVER OF THE FOREGOING RESTRICTIONS.

- 17. ANTENNAS. EXTERIOR TELEVISION, CB RADIO OR OTHER TYPES OF ANTENNA SHALL BE PROHIBITED, PROVIDED HOWEVER, SATELLITE DISHES OR SIMILAR OUTSIDE ELECTRONIC RECEPTION DEVICES NOT EXCEEDING 20 INCHES IN DIAMETER AND NOT VISIBLE FROM THE FRONT BOUNDARY OF THE LOT SHALL BE PERMITTED. THE ARCHITECTURAL COMMITTEE MAY, IN THE PARTICULAR INSTANCE AND UPON WRITTEN REQUEST, APPROVE A WAIVER OF THE FOREGOING RESTRICTIONS.
- 18. LOT MAINTENANCE. NO INOPERATIVE VEHICLE OR MACHINERY SHALL BE STORED ON ANY LOT AND EACH LOT SHALL BE MAINTAINED IN A NEAT AND ORDERLY CONDITION FREE OF RUBBISH, TRASH, OR OTHER DEBRIS AND SHALL BE CUT, TRIMMED, OR MOWED TO PREVENT GROWTH OF WEEDS OR TALL GRASS.
- 19. RECREATIONAL VEHICLES. BOATS, TRAILERS, CAMPERS, MOTOR HOMES, AND OTHER RECREATIONAL EQUIPMENT SHALL NOT BE STORED ON ANY LOT FOR A PERIOD EXCEEDING 24 HOURS IF IN VIEW FROM AN ADJOINING STREET OR FROM AN ADJOINING LOT.
- 20. CLOTHESLINES AND TRASH RECEPTACLES. EXPOSED CLOTHESLINE POLES OR OTHER OUTSIDE DRYING APPARATUS ARE PROHIBITED. GARBAGE CANS AND OTHER TRASH RECEPTACLES SHALL BE OUT OF VIEW FROM ANY ADJOINING STREET OR FROM ANY ADJOINING LOT EXCEPT DURING REASONABLE TIMES NECESSARY TO PERMIT CURBSIDE PICKUP.
- 21. MAILBOXES. AS LONG AS RURAL TYPE MAILBOX IS IN USE IN THE SUBDIVISION FOR UNITED STATES POSTAL SERVICE, ALL MAILBOX PEDESTALS SHALL CONFORM IN DESIGN TO SPECIFICATIONS APPLICABLE TO THE SUBDIVISION AS ESTABLISHED BY THE ARCHITECTURAL COMMITTEE. THE MAILBOX SHALL BE POSITIONED SO THAT THE FRONT FACE IS APPROXIMATELY SIX (6) INCHES IN FROM THE BASE OF THE CURB AND SIX (6) FEET FROM THE "INSIDE EDGE" OF THE DRIVEWAY. "INSIDE EDGE" SHALL MEAN THE EDGE OF THE DRIVEWAY WHICH BORDERS THE LARGEST CONTIGUOUS LOT AREA. THE TOP OF THE MAILBOX SHALL BE FORTY-TWO INCHES FROM STREET LEVEL.
- 22. ANIMALS. NO ANIMALS, LIVESTOCK OR POULTRY OF ANY KIND MAY BE MAINTAINED, BRED, SOLD, OR KEPT EXCEPT THAT TWO DOGS, TWO CATS, OR OTHER HOUSEHOLD PETS MAY BE KEPT, PROVIDED THAT THEY ARE NOT USED FOR COMMERCIAL PURPOSES.
- 23. NOXIOUS ACTIVITY. NO NOXIOUS OR OFFENSIVE TRADE OR ACTIVITY SHALL BE CARRIED OUT UPON ANY LOT, NOR SHALL ANYTHING BE DONE THEREON THAT MAY BE OR MAY BECOME AN ANNOYANCE OR NUISANCE TO THE NEIGHBORHOOD.
- 24. SIGNAGE. NO SIGNS OTHER THAN CUSTOMARY NAME PLATE AND ADDRESS SHALL BE LOCATED ON ANY LOT IN PUBLIC VIEW, EXCEPT ONE SIGN OF NOT MORE THAN FIVE (5) SQUARE FEET ADVERTISING THE PROPERTY FOR SALE, OR SIGNS USED BY A BUILDER TO ADVERTISE THE PROPERTY DURING THE CONSTRUCTION AND SALES PERIOD. NO RENT OR LEASE SIGNS ARE ALLOWED.
- 25. MATERIALS AND STORAGE. NO LOT SHALL BE USED FOR THE STORAGE OF MATERIALS FOR A PERIOD OF GREATER THAN THIRTY (30) DAYS PRIOR TO THE START OF CONSTRUCTION, AND THE CONSTRUCTION SHALL BE COMPLETED WITHIN NINE (9) MONTHS THEREAFTER. EACH LOT SHALL BE MAINTAINED IN A NEAT AND ORDERLY CONDITION.

SECTION IV. ENFORCEMENT, AMENDMENT OR TERMINATION, DURATION, AND SEVERABILITY

A. ENFORCEMENT

THE COVENANTS AND RESTRICTIONS SET FORTH HEREIN SHALL BE COVENANTS RUNNING WITH THE LAND AND WHICH SHALL BE BINDING UPON THE OWNER/DEVELOPER, ITS GRANTEES, SUCCESSORS, AND ASSIGNS. WITHIN THE PROVISIONS OF SECTION I. STREETS AND UTILITY EASEMENTS AND II. RESERVE AREAS ARE SET FORTH CERTAIN COVENANTS AND CERTAIN ENFORCEMENT RIGHTS PERTAINING THERETO, AND ADDITIONALLY THE COVENANTS WITHIN SECTIONS I. AND II., WHETHER OR NOT SPECIFICALLY THEREIN SO STATED, SHALL INURE TO THE BENEFIT OF AND SHALL BE ENFORCEABLE BY THE CITY OF BROKEN ARROW, OKLAHOMA. THE COVENANTS CONTAINED IN SECTION III. HOMEOWNERS' ASSOCIATION AND SECTION IV. PRIVATE COVENANTS SHALL INURE ONLY TO THE BENEFIT OF THE OWNERS OF THE LOTS WITHIN THE SUBDIVISION AND THE HOMEOWNERS' ASSOCIATION. IN THE EVENT THE OWNER/DEVELOPER OR ANY OF ITS SUCCESSORS, GRANTEES, LESSEES, OR ASSIGNS, OR ANY PERSON CLAIMING UNDER THEM, SHALL VIOLATE OR BREACH ANY OF THE COVENANTS AND RESTRICTIONS SET FORTH HEREIN OR IMPOSED HEREBY, THE OWNER/DEVELOPER OR ITS SUCCESSORS, GRANTEES, OR ASSIGNS, ANY OTHER OWNER OF A LOT IN THE SUBDIVISION, AND THE HOMEOWNERS' ASSOCIATION SHALL HAVE THE RIGHT TO MAINTAIN AN ACTION AT LAW OR IN EQUITY AGAINST THE PERSON OR PERSONS VIOLATING OR ATTEMPTING TO VIOLATE ANY SUCH COVENANT OR RESTRICTION, TO PREVENT VIOLATION OR TO COMPEL COMPLIANCE WITH THE COVENANT. IN ANY JUDICIAL ACTION BROUGHT TO ENFORCE THE COVENANTS ESTABLISHED WITHIN THIS DEED OF DEDICATION, THE DEFENSE THAT THE PARTY INITIATING THE EQUITABLE PROCEEDING HAS AN ADEQUATE REMEDY AT LAW IS HEREBY WAIVED. IN ANY JUDICIAL ACTION BROUGHT BY THE OWNER/DEVELOPER, HOMEOWNERS' ASSOCIATION, OR ANY OWNER OF A LOT, WHICH ACTION SEEKS TO ENFORCE THE COVENANTS OR RESTRICTIONS SET FORTH HEREIN OR TO RECOVER DAMAGES FOR THE BREACH THEREOF, THE PREVAILING PARTY SHALL BE ENTITLED TO RECOVER REASONABLE ATTORNEYS FEES AND COSTS AND EXPENSES INCURRED IN SUCH ACTION.

B. AMENDMENT OR TERMINATION

THE COVENANTS CONTAINED WITHIN SECTION I. STREETS AND UTILITY EASEMENTS, SECTION II. RESERVE AREAS, AND SECTION V. ENFORCEMENT, AMENDMENT OR TERMINATION, DURATION, AND SEVERABILITY MAY BE AMENDED OR TERMINATED AT ANY TIME BY A WRITTEN INSTRUMENT SIGNED AND ACKNOWLEDGED BY THE OWNER OF THE LOT OR PARCEL TO WHICH THE AMENDMENT OR TERMINATION IS TO BE APPLICABLE AND APPROVED BY THE BROKEN ARROW PLANNING COMMISSION, OR ITS SUCCESSORS, AND THE CITY OF BROKEN ARROW. THE COVENANTS WITHIN SECTION III. HOMEOWNERS' ASSOCIATION OR SECTION IV. PRIVATE COVENANTS MAY BE AMENDED OR TERMINATED BY A WRITTEN INSTRUMENT SIGNED AND ACKNOWLEDGED BY THE OWNER/DEVELOPER DURING SUCH TIME AS IT OWNS ANY LOT OR PARCEL IN THE SUBDIVISION WITHOUT THE APPROVAL OF ANY OTHER LOT OWNERS, OR, IN THE ALTERNATIVE, BY (1) THE OWNERS OF AT LEAST SIXTY PERCENT (60%) OF THE LOTS IN THE SUBDIVISION OR (2) BY A MAJORITY VOTE OF THE MEMBERS OF THE HOMEOWNER' ASSOCIATION AS EVIDENCED BY WRITTEN

INSTRUMENT SIGNED AND ACKNOWLEDGED BY THE PRESIDENT OF THE HOMEOWNERS' ASSOCIATION. IN THE EVENT OF ANY CONFLICT BETWEEN AN AMENDMENT OR TERMINATION PROPERLY EXECUTED BY THE OWNER/DEVELOPER (DURING ITS OWNERSHIP OF AT LEAST 1 LOT) AND ANY AMENDMENT OR TERMINATION EVIDENCED BY AN INSTRUMENT PROPERLY EXECUTED BY AT LEAST SIXTY PERCENT (60%) OF THE LOTS IN THE SUBDIVISION OR BY THE PRESIDENT OF THE HOMEOWNERS' ASSOCIATION, THE INSTRUMENT EXECUTED BY THE OWNER/DEVELOPER SHALL PREVAIL DURING ITS OWNERSHIP OF AT LEAST 1 LOT. THE OWNER/DEVELOPER MAY DELEGATE ITS RIGHT TO APPROVE ANY SUCH AMENDMENT TO THE ARCHITECTURAL COMMITTEE. AN AMENDMENT OR TERMINATION SHALL BE EFFECTIVE FROM AND AFTER THE DATE IT IS PROPERLY EXECUTED AND RECORDED IN THE OFFICE OF THE COUNTY CLERK OF TULSA COUNTY, OKLAHOMA.

C. DURATION

THESE RESTRICTIONS, TO THE EXTENT PERMITTED BY APPLICABLE LAW, SHALL BE PERPETUAL BUT IN ANY EVENT SHALL BE IN FORCE AND EFFECT FOR A TERM OF NOT LESS THAN THIRTY (30) YEARS FROM THE DATE OF THE RECORDING OF THIS DEED OF DEDICATION, UNLESS SOONER TERMINATED OR AMENDED AS HEREIN PROVIDED.

D. SEVERABILITY

INVALIDATION OF ANY COVENANT OR RESTRICTION SET FORTH HEREIN, OR ANY PART THEREOF BY AN ORDER, JUDGMENT, OR DECREE OF ANY COURT, OR OTHERWISE, SHALL NOT INVALIDATE OR AFFECT ANY OF THE OTHER RESTRICTIONS OR ANY PART THEREOF AS SET FORTH HEREIN, WHICH SHALL REMAIN IN FULL FORCE AND EFFECT.

IN WITNESS WHEREOF, 81ST AND MEMORIAL, LLC, HAS EXECUTED THIS INSTRUMENT THIS ______
DAY OF ______, 2018.

81ST AND MEMORIAL, LLC

AN OKLAHOMA LIMITED LIABILITY COMPANY

BY:
RICHARD DODSON
MANAGER

STATE OF OKLAHOMA)

COUNTY OF TULSA)

BEFORE ME, THE UNDERSIGNED, A NOTARY PUBLIC, IN AND FOR SAID COUNTY AND STATE, ON THIS _____ DAY OF ______, 2018, PERSONALLY APPEARED RICHARD DODSON, TO ME KNOWN TO BE THE IDENTICAL PERSON WHO SUBSCRIBED THE NAME OF 81ST AND MEMORIAL, LLC TO THE FOREGOING INSTRUMENT AS ITS MANAGER AND ACKNOWLEDGED TO ME THAT HE EXECUTED THE SAME AS HIS FREE AND VOLUNTARY ACT AND DEED AND AS THE FREE AND VOLUNTARY ACT AND DEED OF SAID CORPORATION FOR THE USES AND PURPOSES THEREIN SET FORTH

GIVEN UNDER MY HAND AND SEAL OF OFFICE THE DAY AND YEAR ABOVE WRITTEN.

MY COMMISSION EXPIRES: NOTARY PUBLIC

CERTIFICATE OF SURVEY

I, DAN E. TANNER, A LICENSED PROFESSIONAL LAND SURVEYOR IN THE STATE OF OKLAHOMA, DO HEREBY CERTIFY THAT I HAVE CAREFULLY AND ACCURATELY SURVEYED, SUBDIVIDED, AND PLATTED THE TRACT OF LAND DESCRIBED ABOVE, AND THAT THE ACCOMPANYING PLAT DESIGNATED HEREIN AS "SHADOW TRAILS II", A SUBDIVISION WITHIN THE CITY OF BROKEN ARROW, TULSA COUNTY, STATE OF OKLAHOMA, IS A TRUE REPRESENTATION OF THE SURVEY MADE ON THE GROUND USING GENERALLY ACCEPTED PRACTICES AND MEETS OR EXCEEDS THE OKLAHOMA MINIMUM STANDARDS FOR THE PRACTICE OF LAND SURVEYING.

WITNESS MY HAND AND SEAL THIS ______ DAY OF ________, 2018 Dan Edwin Tanner 1435

BY: DAN E. TANNER,

STATE OF OKLAHOMA)) SS COUNTY OF TULSA)

BEFORE ME, THE UNDERSIGNED, A NOTARY PUBLIC IN AND FOR SAID COUNTY AND STATE, ON THIS _____ DAY OF ______, 2018, PERSONALLY APPEARED DAN E. TANNER, TO ME KNOWN TO BE THE IDENTICAL PERSON WHO SUBSCRIBED HIS NAME AS LICENSED PROFESSIONAL LAND SURVEYOR TO THE FOREGOING CERTIFICATE, AS HIS FREE AND VOLUNTARY ACT AND DEED, FOR THE USES AND PURPOSES THEREIN SET FORTH.

OKLAHOMA NO. 1435

LICENSED PROFESSIONAL LAND SURVEYOR

GIVEN UNDER MY HAND AND SEAL THE DAY AND YEAR LAST ABOVE WRITTEN.

MY COMMISSION EXPIRES: NOTARY PUBLIC

SHEET 1 OF 3