

# APPLICATION FOR DEDICATIONS

APPLICATION IS HEREBY MADE TO THE CITY OF BROKEN ARROW TO CONSIDER ONE OF THE FOLLOWING:					
DEDICATION OF: EASEMENT: RIGHT OF WAY: OR	OTHER:				
Property Location: 3602 S. Aspen Arenue  Legal Description: See Affactu d					
Parcel number: 98428-84-28-05970	Block				
Plat name* (if applicable):	ř.				
*If unplatted: Attach legal description					
Project Details (Include-purpose of project, why the request, new proposal, etc.):    Details   Regument -   BAL-1093					
Applicant (Name & Company): Nicole Watts - Kkt Achitects Inc.  Address: 2200 S. Utica Plan #200					
City: State: Ok					
Phone: 918. 744. 4270 Fax: 918. 74	•				
Email: <u>niwe.watsekkt avclutects.com</u>					
Property Owner(s) of Record: the William K. Warr Medical Research Center, Inc.  Address: 4585 S. Yall Are # 1040					
City: State: State:	Zip: <u>74/3</u> ρ				
Phone:Fax:					
Email:					
SIGNATURE OF APPLICANT:DATE:	7.11.2014				
(TYPE OR PRINT NAME OF APPLICANT SIGNING):					
□ CHECK BOX IF ATTACHING OWNER'S SIGNATURE AUTHORIZATION FORM					
SIGNATURE OF PROPERTY OWNER(S): DATE	:				
(PRINT NAME OF OWNER(S) SIGNING):	- X				



### APPLICATION FOR DEDICATIONS

APPLICATION IS HE	REBY MADE TO THE CITY O	OF BROKEN ARROW TO	CONSIDER ONE	OF THE FOLLOWING:
DEDICATION OF:	EASEMENT:	RIGHT OF WAY:	OR	OTHER:
	3002 S. Aspen See Alfached	Lot		Block
Parcel number:	98428-84-28-0			
Plat name* (if applic	1			
	ch legal description			
	ude-purpose of project, why  BAL		sal, etc.):	
	Company): <u>Nicole lua</u> S.Utica Place	Hs- Kkt Ach	tects. Inc.	
City: Ind son	1.41.62	State: ())/c	-	Zip: 74114
Phone: 918, 74	4.4270	Fax:	918.74	14.7849
	atte exict auchitec			
Property Owner(s) o	of Record: The William \$	K. Waven Medi	ial Rosean	ch Centu, Inc.
City: <u>Julse</u>	·	State: <i>②</i> /c		_Zip: <u>74/3.p</u>
Phone: 918- H	92-8100	Fax:	918-481	. 1935
Email: +COOp	per O Saint Francis	· com		
SIGNATURE OF AF	PPLICANT: Mangas	( diet	DATE:	7.11.2014
	IAME OF APPLICANT SIGN	VING): Nucle	Nath	
□ CHECK BOX IF	ATTACHING OWNER'S SI	GNATURE AUTHORIZA	ATION FORM	
	ROPERTY OWNER(S):	meller		E: 7/21/16
(PRINT NAME OF C	OWNER(S) SIGNING):	Homas E. Co	OPER	



## APPLICATION FOR DEDICATIONS

# GUIDELINES FOR SUBMITTAL OF APPLICATION FOR DEDICATION OF AN EASEMENT(S), RIGHT-OF-WAY(S) OTHER

Confirm the following was submitted with application, incomplete applications will not be processed:

- Parcel number (required-obtain from County Tax Bill)

  Detailed description of reason for request (PDF or hard copy and word doc./email)

  Original Legal documents signed and executed by all relevant parties (templates available upon request)

   All documents with legal descriptions must have stamp and original signatures of licensed Land Surveyor

   All signatures, seals, and stamps must not encroach into the 1 (one) inch margins on documents

  Survey depicting the entire property

   Survey of entire easement, or right-of-way or other dedication
  - Survey of portion to be dedicated
     Location Map using Broken Arrow Street names
- Legal description AND address of the subject property
- <u>Legal description</u> of entire dedication
- Email all PDF's AND required word doc's as requested per application (mhilton@brokenarrowok.gov)
- Fee: Per Manual of Fees, there are currently no fees for dedications by separate instrument

#### CITY STAFF TO COMPLETE THIS SECTION

REC'D BY:	FEE:	RECEIPT NO. :	
PROJECT NAME (IF A	APPLICABLE):		Received Date
CITY COUNCIL DATE:	i		
			(Date Stamp Here)
NOTES:			
	15)		

### **EXHIBIT "A" (1 OF 2)**

### **LEGAL DESCRIPTION**

OWNER: THE WILLIAM K. WARREN MEDICAL RESEARCH CENTER, INC.

Section 28, T-18-N, R-14-E

#### Parcel 2.0 – Deed of Dedication

**Real Estate**A tract of land for the purpose of a deed of dedication being a part of the Northeast Quarter (NE/4) of Section Twenty-Eight (28), Township Eighteen (18) North, Range Fourteen (14) East of the Indian Base and Meridian, Tulsa County, State of Oklahoma, more particularly described as follows:

#### **Deed of Dedication Description: 2.0**

Commencing at the Northeast corner of Said Section 28; Thence S 01°26'31" E along the east line of said NE/4 a distance of 40.00 feet; Thence S 88°43'38" W a distance of 125.00 feet to a point on to the Point of Beginning; Thence S 46°21'27" E a distance of 35.41 feet; Thence S 88°43'38" W a distance of 250.25 feet; Thence N 61°16'16" W a distance of 10.00 feet; Thence S 88°43'38" W a distance of 444.61 feet; Thence N 01°26'31" W a distance of 35.25 feet; Thence N 88°43'38" E a distance of 333.50 feet; Thence S 01°26'31" E a distance of 15.25 feet; Thence N 88°43'38" E a distance of 345.00 feet to the Point of Beginning. Containing 0.46acres, more or less.

#### Real Property Certification

I, A. B. Watson Jr., certify that the attached legal description closes in accord with existing records, is a true representation of the real property as described, and meets the minimum technical standards for land surveying in the State of Oklahoma.

Surveyor's Name: **A. B. Watson Jr.** 

A. B.

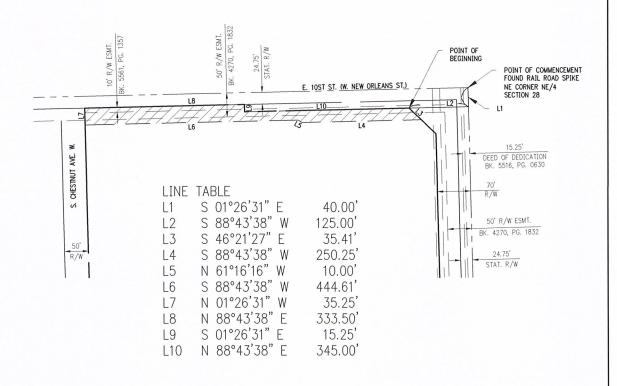
WATSON JR. L.S. 1057 Surveyor's Name: **A. B. Watson Jr.** Oklahoma P.L.S. # **1057** Certificate of Authorization No. **973** CA expiration date: **June 30, 2018** 




## EXHIBIT "A" (2 OF 2) DEED OF DEDICATION


	15406300
	2.0
	TULSA
EANS ST & S	ASPEN AVE
0 SF	0 AC
0 SF	0 AC
20,116 SF	0.46 AC
N/A	N/A
N/A	N/A
0 SF	0 AC
	0 SF 0 SF

OWNER: THE WILLIAM K. WARREN MEDICAL RESEARCH CENTER, INC.





CRAFTON, TULL & ASSOCIATES, INC. CA 973 (PE/LS) EXPIRES 6/30/2018



LEGEND

PERMANENT DEED OF DEDICATION

8/05/16

SHEET 2 OF 2

